





Bound Brook and South Bound Brook, New Jersey Pedestrian and Bicycle Travel Plan





Outline

Background Research Overview Walkability Assessment Overview **Key Intersections/Priority Areas** Placemaking and Public Input **Implementation & Policy Actions Funding Resources Q&A** and Next Steps

Background Research Overview

STUDENT TRAVEL TALLIES EXISTING SCHOOL DISTRICT POLICY CRASH ANALYSIS



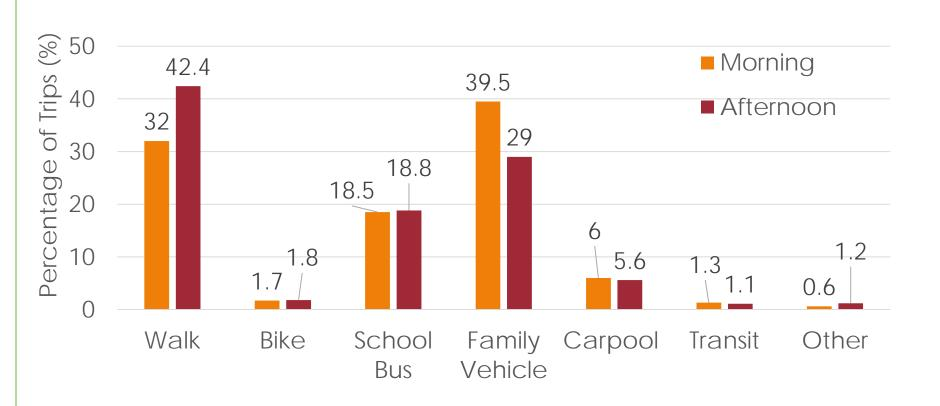


Quick Facts

At least 30% of student walk to school in both Bound Brook or South Bound Brook

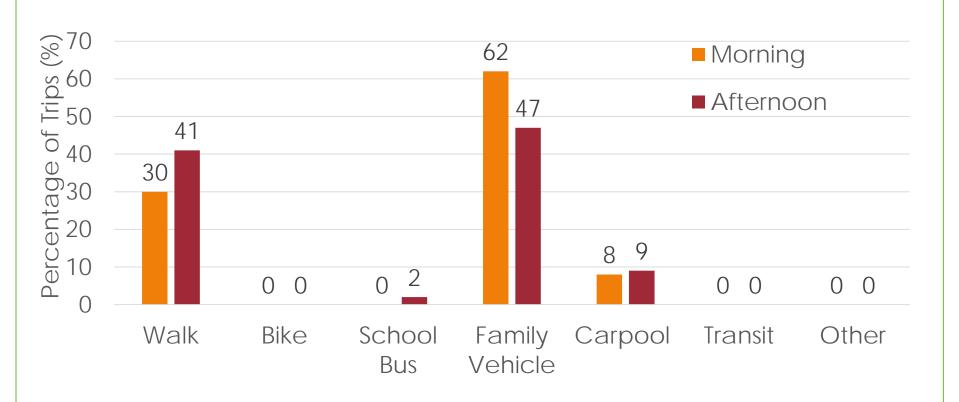
Less than 5% of student **bike** to school in both Bound Brook or South Bound Brook

Student Travel Tally - Bound Brook



Source: Voorhees Transportation Center

Student Travel Tally – South Bound Brook



Source: Voorhees Transportation Center

January 2018

Bound Brook School District Policy (1)

- Student Use of Vehicles on School Grounds (5514)
 - Outline student bicycle uses
 - Students must comply with state and local laws
 - Student must park bikes in a designated area outside school building
- Walking and Biking to School 5514.5
 - Students under 17 must wear helmets
 - Students in grades K 3 walk with adult supervision.
 - Students should wear bright and reflective clothing



Bound Brook School District Policy (2)

District Sustainability Policy (7461)

- Incorporate Safe Route to School Program
- Bike and walk to school where it is safe and to make it safe where it is not safe
- The Board of Education will collaborate with municipal, county, and state agencies to build a safe, accessible, and convenient pedestrian and bicycle routes to and from school.



Source: New Jersey Safe Routes to School Program Strategic Plan Update (November 2012)

Bound Brook School District Policy (3)

Bound Brook Student Expectation Manuals

- Bound Brook High School
 - "Walk on sidewalks"
- Bound Brook Elementary School
 - prohibit scooters and skateboards
- Bound Brook Middle School
 - Stay in designated areas and on walkways
 - Keep hands and feet to yourselves
 - Pay attention to your surroundings
 - Be respectful of community members
 - No skateboarding or bicycle riding on school grounds

South Bound Brook School District

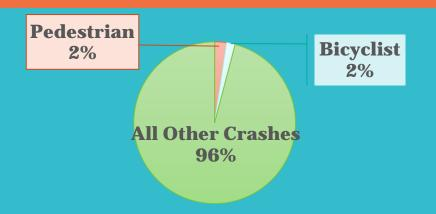
Robert Morris School –

- School Bicycling Policy
 - Bicycle riding to school is permitted for students with consent of their parents.
 - The school is not responsible for theft or damage.
 - Scooters and skateboards are not permitted.
- School Arrival Policy
 - Student should arrive school between 8:16 to 8:30 am
 - No supervision before 8:16 am



Crash Analysis (2012 - 2016)

Bound Brook



Severity	Pedestrian	Bicyclist
Fatality	1	0
Injury	33	25
Property Damage Only	1	0
Total	35	25

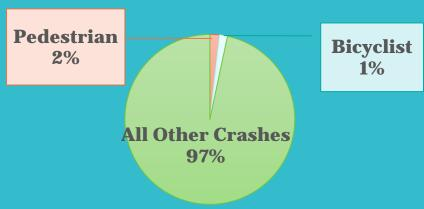
Year	2012		2014		2016
Pedestrian	5	6	7	10	7
Bicyclist	4	11	4	2	4
Total	9	17	11	12	11

Crash by Time of Day



Crash Analysis (2012 - 2016)

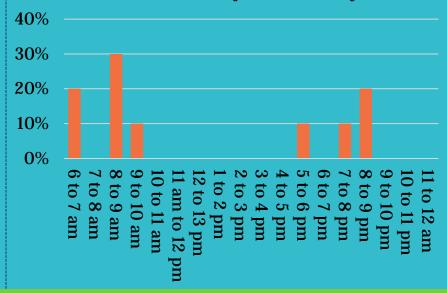
South Bound Brook



Severity	Pedestrian	Bicyclist
Fatality	0	0
Injury	6	2
Property Damage Only	0	3
Total	6	5

Year	2012	2013	2014	2015	2016
Pedestrian	1	1	1	0	3
Bicyclist	0	1	1	1	2
Total	1	2	2	1	5

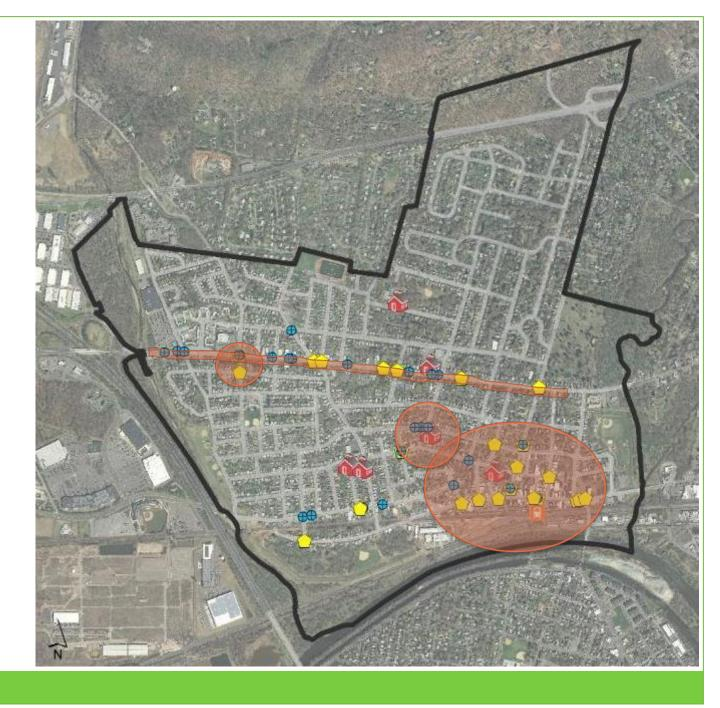
Crash by Time of Day

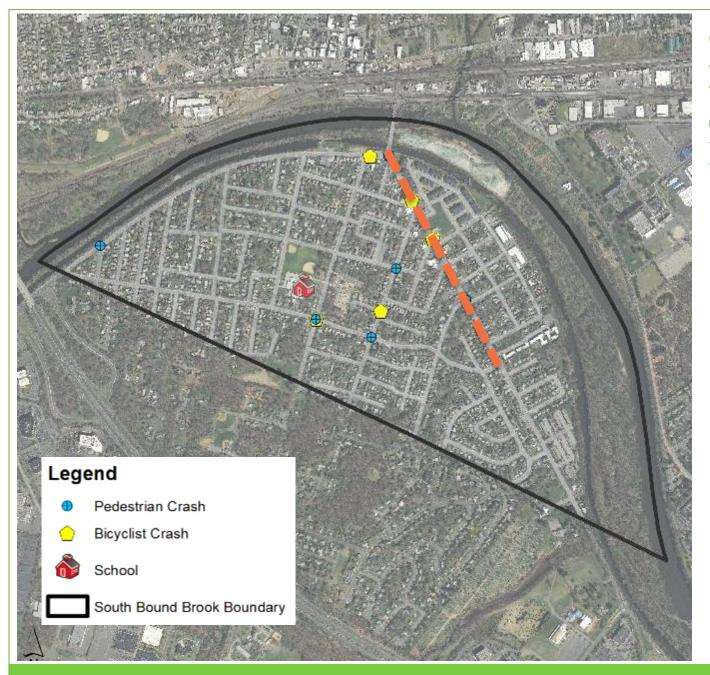


Crash LocationBound Brook

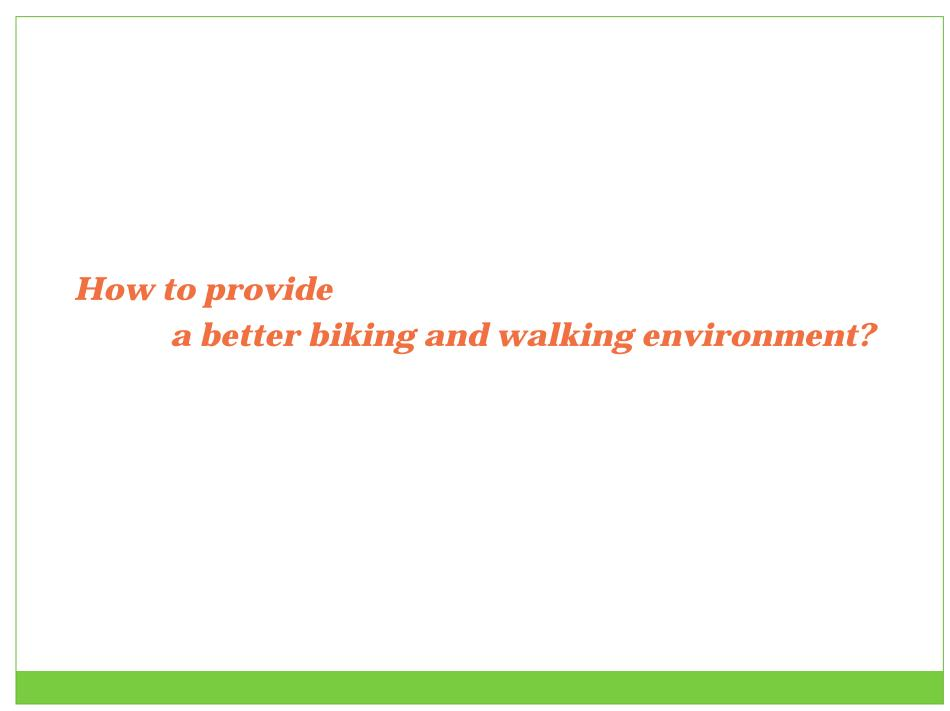
Legend

- Pedestrian Crash
- Bicyclist Crash
- School
- Train Station
- Bound Brook Boundary





Crash Location South Bound Brook



Walkability Assessments

- Route selection
- General observations
- Site specific concerns
- Common concerns





Route Selection





Crash Type	Bound Brook
Pedestrian	35
Bicyclist	25
Total	60

Route Selection



Crash Type	South Bound Brook
Pedestrian	6
Bicyclist	5
Total	11







Lafayette School, Bound Brook



Lamonte School, Bound Brook



Lamonte School One-Way, Bound Brook



Utility Box at the D&R Canal, South Bound Brook



Decorated Utility Box in Raritan, NJ Photo: RideWise, Inc



Downtown, South Bound Brook



Lambertville, NJ



Vossler Ave and West High St, Bound Brook



Source: NACTO Urban Street Design Guide

Bound Brook Concerns



Lamonte School, Bound Brook



New Brunswick, NJ

Bound Brook Concerns



Lafayette School, Bound Brook



Lafayette School, Bound Brook

South Bound Brook Concerns



D&R Canal Park, South Bound Brook



D&R Canal Park, South Bound Brook

South Bound Brook Concerns



D&R Canal entry points



D&R Canal entry points



Main Street, South Bound Brook









Bumpy pads near Robert Morris School, South Bound Brook



Intersection of W 2nd St and Fairview Avenue, Bound Brook



Main Street, Bound Brook

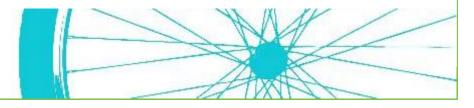
Key Intersections

PRIORITY AREAS FOR IMPROVEMENT









General Recommendations

- ADA compliance
- Bike infrastructure
- Decreasing curb radii
- Daylighting crosswalks
- High visibility crosswalks
- Traffic calming measures






ADA Compliance



Photo: NJ Safe Routes to School Resource Center

ADA Truncated Domes a.k.a. bumpy pads

ADA Compliance



Improper Placement/Obstructions


ADA Compliance





ADA push buttons/Countdown signals/Increased crossing time

Tool: Pedestrian Refuge Island



Bike Infrastructure



Bike Racks

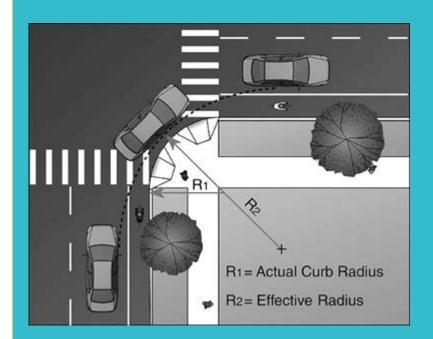
Bike Infrastructure





Sharrows Bike Lane

Decreasing Curb Radii

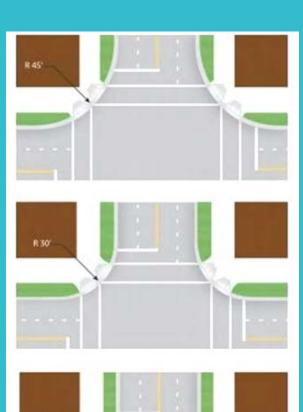


 $Source: Pedestrian\ Safety\ Guide\ and\ Countermeasure\ Selection\ System$

R 45°

R 30°

R 15°



Preferr ed

Undesirable

Credit: Michele Weisbart

Daylighting



Photo: NJ Safe Routes to School Resource Center

Curb Extensions

Daylighting




Photo: NJ Safe Routes to School Resource Center

Daylighting




Bike Corral

High Visibility Crosswalks






Lane Narrowing



Lane Narrowing

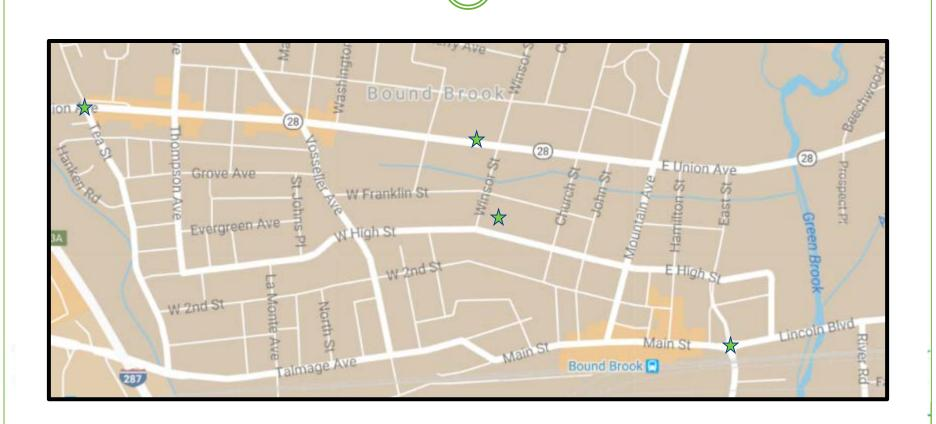


Road Diet




Road Diet

Bound Brook



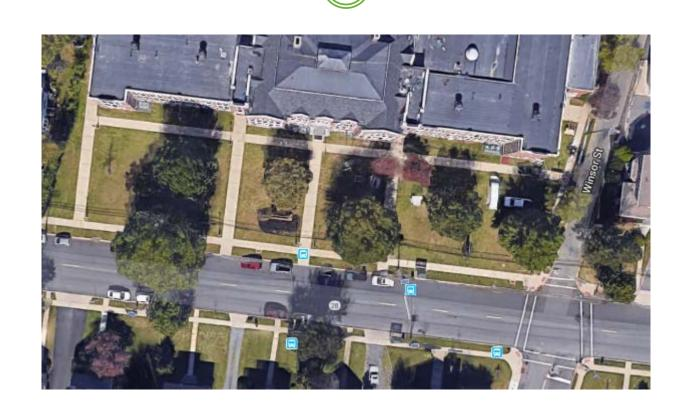








NJ-28 at B.B. High School



NJ-28 at B.B. High School






Recommendation

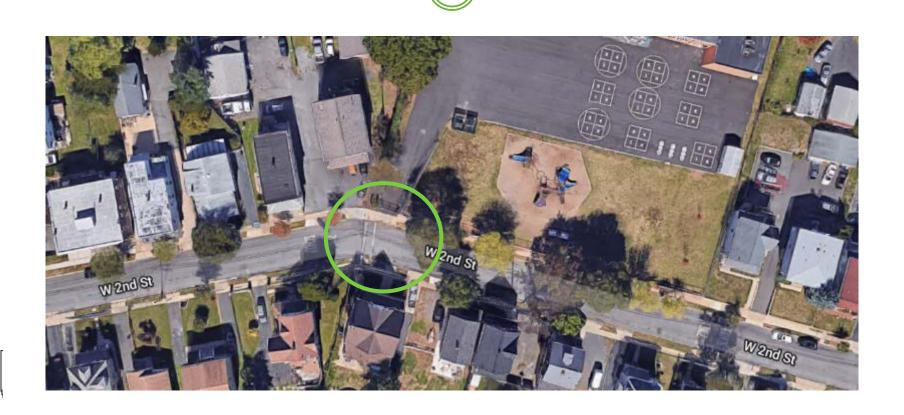


Photo: NJ Safe Routes to School Resource Center

NJ-28 at B.B. High School



2nd Street behind Lafayette





2nd Street behind Lafayette




2nd Street behind Lafayette








Roundabout



Roundabout



Roundabout

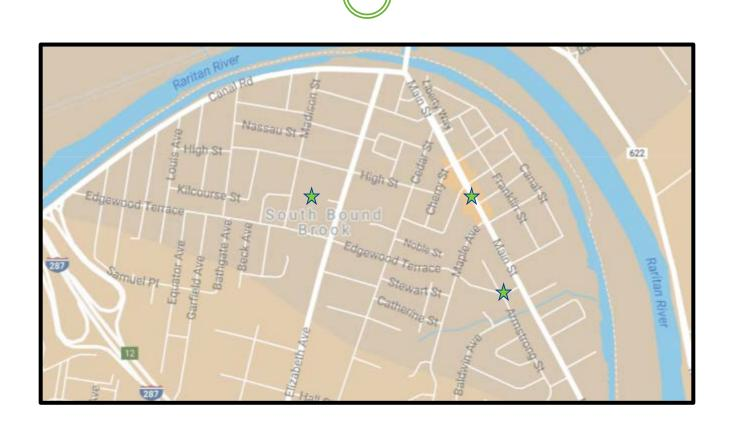




Recommendation



South Bound Brook



Main Street Corridor






Main Street Corridor








Main Street Corridor



Main Street Corridor



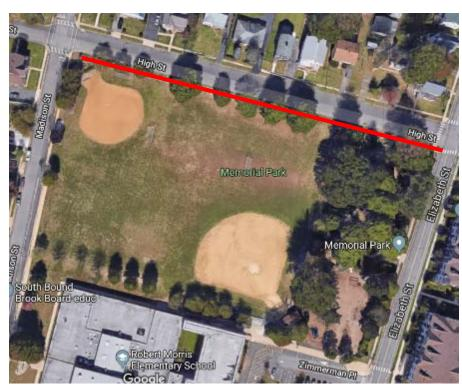


Robert Morris School



Memorial Park





Edgewood Terrace and Armstrong Street






Placemaking & Public Input








Outdoor Seating - Highland Park, NJ



Parklet - Princeton, NJ



Parklet - Princeton, NJ




Parklet - Princeton, NJ



Pop-Up Parklet - Morristown, NJ



Pop-Up Parklet - Trenton, NJ




Street Fair - Millburn, NJ



Street Quilt - Montclair, NJ



Street Closure - Somerville, NJ



Yarn It Project - Glassboro, NJ



Yarn It Project - Glassboro, NJ



Yarn It Project - Glassboro, NJ



Tactical Urbanism





Power of 10+



City/Region

10+ MAJOR DESTINATIONS

Destination

10+ PLACES IN EACH

Place

10+ THINGS TO DO, LAYERED TO CREATE SYNERGY

Power of 10+: Bound Brook




Main Street Corridor - Bound Brook




Officer Sam Kriney Memorial Park - Bound Brook




Queens Bridge - Bound Brook



Codrington Park - Bound Brook




Public Library - Bound Brook



Train Station - Bound Brook



Traffic Circle - Bound Brook



Railroad Underpass - Bound Brook



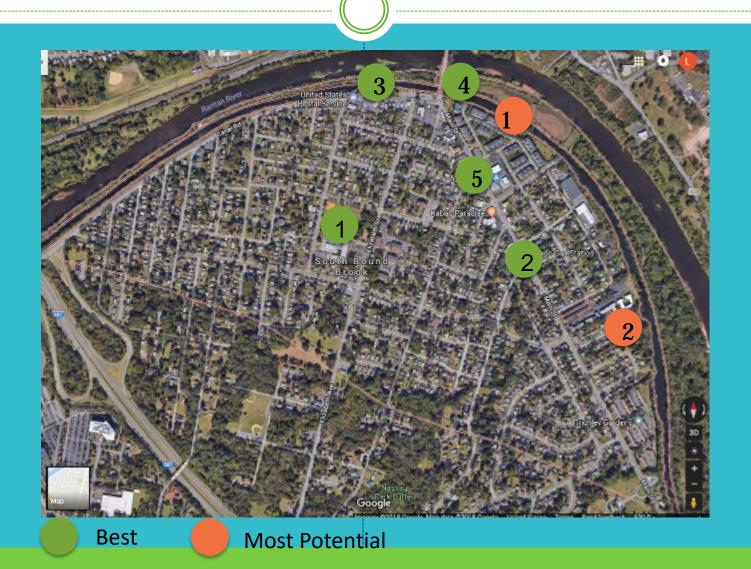
Bound Brook High School



Bound Brook High School



Power of 10+: South Bound Brook




Memorial Park - South Bound Brook




Main Street - South Bound Brook




D&R Canal State Park - South Bound Brook




Queens Bridge - South Bound Brook




Hi-Tams Ice Cream - South Bound Brook




Trail behind Canal Walk - South Bound Brook




Abraham Staats House



Abraham Staats House



Abraham Staats House



Public Input: Middle Earth

Bound Brook High School

- Bus shelter improvements
- Bike rack

Raritan River Access

- Environmental clean up
- Seating area
- Kayak access



Public Input: Middle Earth

Public Programming

- Hamilton Street, Bound Brook
- Memorial Park, South Bound Brook

Areas for Improvement

- Downtown Bound Brook
- Edgewood Terrace, South Bound Brook



Implementation

POLICY ACTIONS AND MOVING FORWARD

How to move forward to a more bike/ped friendly community in approachable steps.







The 5 Es of Bike/Ped



What are the 5 Es?

- 1. Education
- 2. Encouragement
- 3. Engineering (and green engineering)
- 4. Evaluation
- 5.Enforcement



Middle Earth students brainstorm engineering ideas



Quantifying the Es



Costs

- Low Cost
 - 0 \$2,000
- Medium Cost
 - 0 \$2,000-\$ 10,000
- High Cost
 - o > \$10,000

Timeframes

- Short-term
 - o 6 months to a year
- Medium-term
 - 1-5 years
- Long-term
 - 5+ years





Education







NJ students practice street crossing
Photo: RideWise

- On-bike education
- Short-term
- Low-cost (<2k-with grant)
- Partner with RideWise and the local police







Enforcement









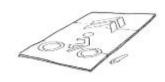
- Enforce anti-idling laws in school zones
- Local ordinance?
- Partner with police
- Short term & ongoing
- Variable/low cost (<2k)



Officer joins NJ children walking to school







Encouragement







- Low cost (<2k)
- Short term
- Student bike/ped chalk murals
- Partnership with student and senior clubs
- Tactical Urbanism Guide



Florida students use temporary spray chalk to decorate street

Photo: Tactical Urbanism Guide





Engineering








- Medium cost
- Medium-term



Bumpouts and daylit crosswalks
Photo: Tactical Urbanism Guide





Green Engineering







- Trees in drained bioswale along SBB main street corridor
- High cost >10k
- Long term
- Possible DEP funding

Bioswale with tree pit Source: Rutgers Green Infrastructure Guide






Evaluation







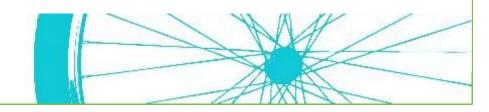
Walk audit in New Brunswick

- Periodic bike/walk assessment
- Variable term
- Partner with RideWise and/or with local citizens

Funding & Resources

FEDERAL, STATE & OTHER FUNDING





State Funded Programs:

+ Extra point given to towns with a Complete Streets policy



Federally Funded Programs:

- + Extra point given to towns with a Complete Streets policy
- + Extra point given to School
 District with supportive
 Walk/Bike to School or
 School Wellness Policies



Stormwater Management - Washington St. Hoboken Green infrastructure to capture stormwater runoff: 19 bioswales in pedestrian curb extensions on Washington Street and First Street & expanded street tree pits funded through NJDEP & DHTS





Grant Writing Tips



Who should be involved?



What are the priority issues?

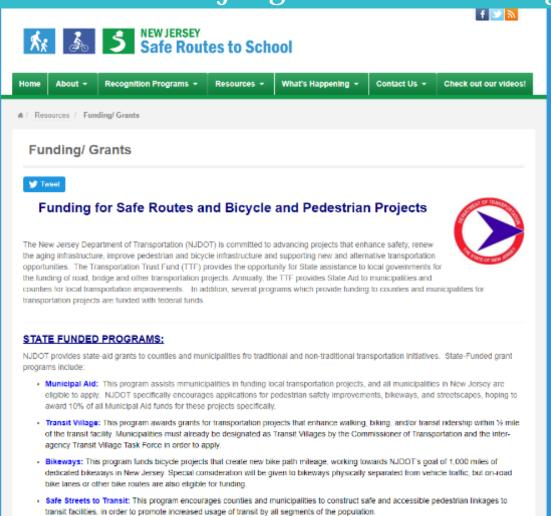


How can you show the problem(s)?

Resources



www.saferoutesnj.org/resources/funding



Thank You!

Next Steps



- Kristiana Barr
- Li-Yan Chang
- Rachel Fifield
- Riddhi Parikh
- Jill Walsh